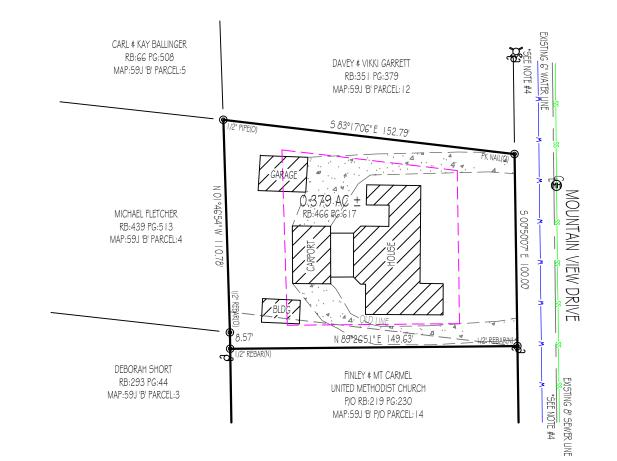
NOTES:


- I. THIS SURVEY WAS CONDUCTED FROM THE CURRENT DEED OF RECORD AND IS SUBJECT TO ANY INFORMATION WHICH A TITLE SEARCH WOULD REVEAL.
- 2. THIS SURVEY IS SUBJECT TO ANY EASEMENTS, RIGHTS OF WAYS, AND/OR LEASES WHICH COULD AFFECT THE PROPERTY.
- 3. BEING LOT 19, 20, 21, \$ 22 OF MOUNTAIN VIEW HEIGHTS SUBDIVISION, RECORDED IN PLAT CABINET:96, PAGE:50.
- 4. PROPERTY IS LOCATED IN ZONE R-A WITHIN SPARTA CITY LIMITS AND IS SUBJECT TO ALL ZONING REGULATIONS FOR ZONES R-A.

MINIMUM BUILDING SETBACK LINES AS FOLLOWS: FRONT: 30' SIDE: | 2'

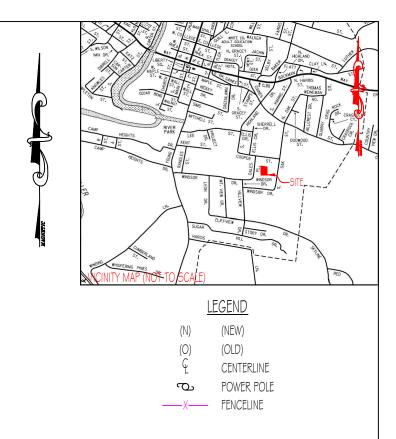
30' REAR:

RLS#2171









5	MILDRED BUMBALOUGH 3 1 9 MOUNTAIN VIEW DRIVE	
ng	I ST CIVIL DISTRICT	TOTAL ACRES: 0.379 AC ±
1 🔨	WHITE COUNTY, TN	SCALE: "=50'
✓ +	P/L RB:466 PG:617	TAX MAP:59J"B" PARCEL: 13
	P/O WD:165 PG:863	TAX MAP:59J"B" P/O PARCEL: I 4
v	DATE: 10/28/2020	DRAWING: 20-370 A3